Failure Knowledge Database / 100 Selected Cases

# Eruption of Mount Usu March 31, 2000 at Mt. Usu in Hokkaido

Masayuki Nakao (Institute of Engineering Innovation, School of Engineering, The University of Tokyo)

On March 27, 2000, volcanic activity and the number of earthquakes started to show an increase around Mount Usu located on the Northern Japanese island of Hokkaido. Some fault lines were found in the western side of Mt. Usu. At 13:07 on March 31, the western flank of the mountain er upted for the first time in 23 y ears, sending white smoke and ash over a large area including the towns of Abuta, Soubetsu, Otaki and the cities of Tomakomai and Chitose (Figure 1). The second eruption from Mt. Kompira spewed hot rock and steaming mud towards the hot spring resort towns, swallowing bridges nearby.

Experts say that Mt. Usu erupted because a lava dome located 10 km below the surface grew as a deeper core eruption spewed lava into it.

Despite the threat of powerful vol canic activity, there we reno injuries or fat alities. It was lar gely due to effective crisis management, which enabled quick circulation of fin formation, cooperation of agencies, preparation of a hazard map, and safety consciousness of residents. As a result, 234 homes were destroyed and 217 homes were damaged. The overall damage amounted to 10.3 billion yen. Photo 1 shows the first eruption of Mt. Usu.



Photo 1. Mt. Usu Eruption with Pyroclastic Flows, the First Time in 23 Years [1]

## 1. Event

On March 27, 2000, volcanic tem blor and activity and the number of elarthquakes started to show an increase around Mt. Usu located on the Northern Japanese island of Hokkaido. Some fault lines were found in the western side of Mt. Usu. At 13:07 on March 31, the western flank of the mountain erupted for the first time in 23 y ears, sending white smoke and a shover a large area including the towns of Abuta, Soubetsu, Ota ki and the cities of Tomakomai and Chitose (Figure 1). The second eruption from Mt. Kompira s pewed hot rock and steaming mud towards the hot spring resort towns, swallowing bridges nearby.

Despite the threat of powerful volcanic activity, there have not been any injuries or fatalities.

As a result, 234 hom es were destroyed and 217 homes were da maged. The overall damage amounted to 10.3 billion yen. Photo 1 shows the first eruption of Mt. Usu.

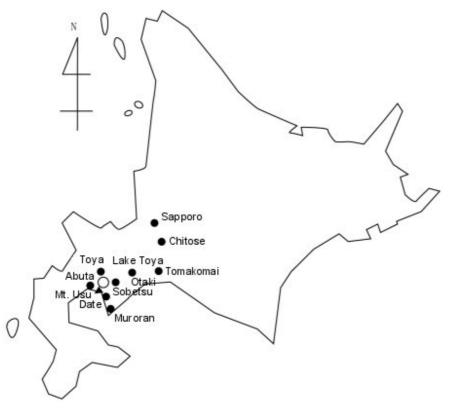


Figure 1. Communities Affected by Eruption of Mt. Usu

## 2. Course

On Mar ch 2 7, the Muroran L ocal Meteorological Ob servatory and the Usu Volcano Observatory of Hokkaido University obtained readings of three earthquake activities near Mt. Usu by noon. The frequency of earthquakes increased every hour. The number of earthquakes in an hour almost multiplied to 7, 13, 24,

and 42 tremors starting at 19:00 on the same day. There were total 109 earthquakes on that day (normally 20 to 30 a month).

On March 28, out of 590 volcanic earthquakes, 69 were noticeable to the residents of nearby towns.

On March 29, volcanic activity intensified around Mt. Usu. The area had 1,628 tremors including the ones of magnitude 3.4 and 3.5 occurred at 7:08 and 9:42 respectively, in which 628 were noticeable to the residents.

On March 30, Japan Ground Self-Defense Force sent a helicopter to the site just above the hypocenter of volcanic earthquakes, and experts including Professor Okada, director of the Usu Volcano Observatory of Hokkaido University (located in the mountainside of the Sobetsu hot spring resort) observed new chains of cracks as long as 100 meters in the nor thwestern part of the caldera rim (at the west ridge of the nor th Byobu mountain). New fault lines were also found in front of Toya Kyokai Clinic in the hot s pring resort town of Lake Toya as well as near the hot spring r esort town of Sobetsu. The daily volcanic earthquakes had increased to 2,454, in which 537 were noticeable to the residents.

On March 31, the volcano erupted at 13:07 after two decades of silence, spewing a plume of ash and smoke over the surrounding areas. At 14:00, a plu me of ash rose over 3,200 meters into the sky from the crater located at the western p art of the su mmit, and was car ried east-northeast by the wind. Although the emission of ash and cinders declined to 800 meters in height as the eruption declined about 2 hours later at around 15:00, volcanic ash reached a la rge area including the towns of Abuta, Soubetsu, Otak i and the cities of Tomakomai and Chitose.

In the early morning at 3:12 on April 1, while the largest tremors of magnitude 4.8 (5.0 in Sobetsu), were jolting the area, another eruption occurred near the Route 230 in the flank of Mount Konpira located at northwest of the craters that erupted on the prev ious day. The third eruption occurred at 11:50 about 350 meters south of the hot spring resort town of Lake Toya, which was 600 meters east of the craters that had already erupted.

On April 2, the eruption activity continued at Mt. Konpira. Hot rock, gas and a plume of ash and smoke billowed over the towns nearby. The steaming mud flowed down the mountain towards the hot spring resort town of Lake Toya.

On April 9, the steaming mud flowed over a landslide prevention barrier at the Nishiyama River channel and into a drain that runs through the resort area.

On April 10, the steaming mud washed away two bridges at the Nishiyama River.

As se ismic activity near the v olcano b egan to increase, approximately 16, 000 r esidents of the Usu communities of Date, Sobetsu and Abuta moved to evacuation centers, where people stayed for 5 days at least and 5 months at most.

## 3. Cause

The eruptions of Mt. Usu were most likely caused by subsurface magma movements. A lava dome located 10 km below Mt. Usu grew as a deeper core eruption spewed lava into it. Volcanic earthquakes took place

as the magma in the lava dome sought surface vents and broke bedrocks (precursors to a volcanic eruption). Magnitude of earthquakes became stronger as the magmas ascended to the s urface. Cracks occur on the fragile parts of the bedrocks as magmas ascended to a depth of 2 to 3 km. Magmas then passed through the aquifers located 100 meters be low the sur face, c ausing v iolent water-assisted explosions t hat spewed fragmented magmas.

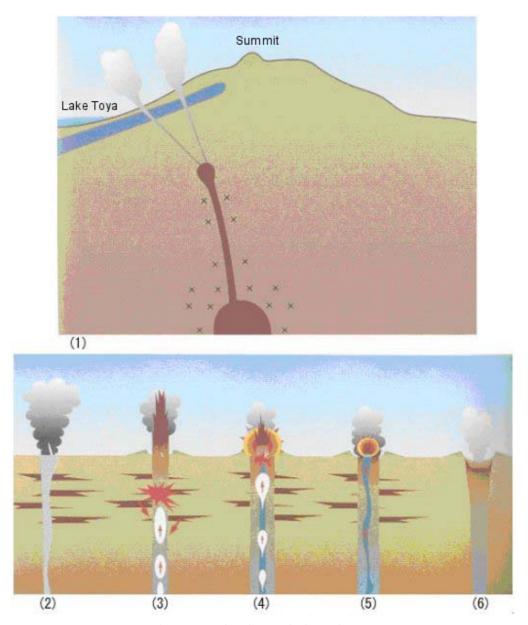


Figure 2 (1) through (6) illustrate the steps from outbreak to end of the eruptions.

Figure 2. Outbreak to end of eruption [1]

Despite the massive steam explosions, there were no injuries or fatalities. In the next section, we will see in

details on the crisis management taken during the volcanic activity.

### 4. Immediate Action

The government and agencies took various actions as they observed a development of volcanic activity. There are four types of volcanic information that a meteorological observatory issues.

In or der to wat ch v olcanic acti vity f ull-time, se ismographs and observation cameras are set up at the observations sites of five active volcanoes, Mt. Meakan, Mt. Tokachi, Mt. Tarumae, Mt. Komaga and Mt. Usu. A meteorol ogical observatory issues "perio dic volcanic information" to report the up-to-date information on volcanic activity on a regular basis. Of the higher degree of urgency than this is "volcano observation information" which a meteorological observatory issues to report detailed information on volcanic activity either periodically or as ne eded. The next urgently issued is "special bull etin" which a meteorological observatory issues to report detailed information on volcanic activity either periodically or as ne eded. The next urgently issued is "special bull etin" which a meteorological observatory is sues to a ctivity. Then, "emergency volcanic alert" is issued to alert the public when volcanic activity is inten sified and p otentially life threatening.

At 0:50 on March 28, the Mu roran L ocal Meteorological Obs ervatory issued t he first special bulletin reporting "Earthquake activities increased near Mt. Usu. The focal area of noticeable tremors was near Mt. Usu". At 11:00, a press conference was held at the Sobetsu town office, and Professor Hiromu Okada of Hokkaido University reported a possible volcanic earthquake in a near future. At 11:50, Yoshiaki Iida, the chairman of the Co ordinating Co mmittee for P rediction of Volcanic Eruptions (Japan Me teorological Agency) warned th e public of a poss ible volcan ic er uption. Officials issued a v oluntary ev acuation advisory to certain areas of the towns of Date, Abuta and Sobetsu. About 400 residents were evacuated.

At 11:10 on March 29, the Muroran Local Meteorological Observatory issued the first emergency volcanic alert alarming the public of the increasing frequency of earthquakes as a signal of an imminent eruption. At 18:15, Professor Okada had a press conference and reported an increased likelihood of an eruption from the northwest flank of Mt. Usu in the next few days, if not definitely in a week. Officials issued an evacuation advisory, which was soon r aised to a n evacuation directive at 1 8:30, to the to wns of Date, Abuta a nd Sobetsu. About 9,500 residents left their homes. (Out of 1,628 tremors on that day, 628 were noticeable to the residents.)

At 10:00 on March 30, the Mt. Usu F ield Liaison and Coordination Committee studied the hazard map (Figure 3).

At 3:20, the M uroran Local Meteorological Observatory issued the second e mergency volcanic a lert alarming the public of the new chains of cracks as long as 100 meters in the northwestern part of the caldera rim (at the west ridge of the north Byobu mountain). Officials issued an evacuation directive to residents (475 households and 1,319 residents total) of Tsukiura, Irie and Takasago in the town of Hikita. (The daily volcanic earthquakes had increased to 2,454, in which 537 were noticeable to the residents.)

At 13:07 on March 31, the volcano erupted from the western flank of the mountain for the first time in 23 years.

At 14:00, a cabinet meeting was held in the office of the Prime Minister to support the setting up of two emergency centers, the Mount Usu Eruption Emergency Center and the Field Emergency Center (at Date City Hall). Officials issued an evacuation directive to all areas of the town of Hi kita except Shimizu and Hanawa. (The evacuated reached 15,815 in total.)

On April 1, another eruption occurred in the flank of Mount Konpira.

On April 2, the eruption activity continued at Mt. Konpira spewing hot rock, steaming mud, a plume of ash and smoke. The steaming mud flowed down the mountain towards the hot spring resort town of Lake Toya. Officials lifted the evacuation order for selected areas (total 123 households and 375 residents) in the city of Date. Among the Abuta residents staying at the Toyoura shelters, 2,000 were relocated to shelters in the towns of Osyamanbe and Toya.

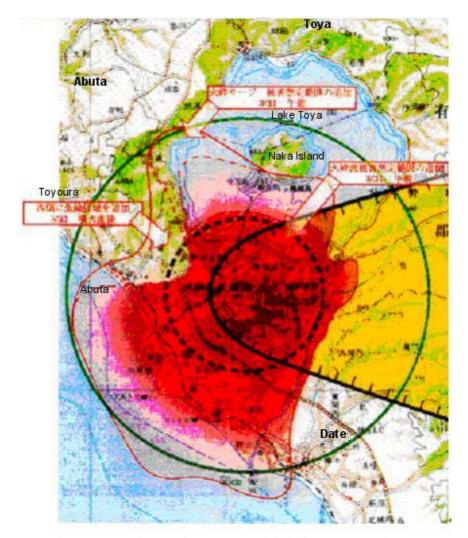


Figure 3. Hazard Map of Mt. Usu, Modified after 2000 Eruption [1]

On April 5, the Coordinating Committee for Pr ediction of Volcanic Erupt ions of Mt. Usu (Japan

Meteorological Agency) rePORT 68,166,190,246,130,116

eruption could occur within the couple of days, if not within the next two weeks.

On April 7, the government's tarted building regular relocation facilities to provide 500 ho mes for evacuated people.

On April 8, officials allowed one-hour visit of residents to their homes in the town of Syowa-Shinzan and the hot spring resort town of Sobetsu.

On April 9, the steaming mud flowed over a landslide prevention barrier at the Nishiyama River channel and into a drain that runs through the resort area.

On April 10, the steaming mud washed away two bridges at the Nishiyama River.

On April 12, the Coordinating Committee for Prediction of Volcanic E ruptions (Japan M eteorological Agency) announced that there was no sign of a violent eruption and the volcanic activity might remain in the present state for a while.

On April 13, 4,700 residents of one city and two towns began to r eturn home after officials lifted some evacuation or ders that had been in place. All residents of the city of Da te were allowed to leave the evacuation sites.

On April 22, the Coordinating Committee for Prediction of Volcanic Eruptions and experts reported that the volcano appeared to calm down.

On May 2, the government completed construction of regular relocation facilities in the towns of Sobetsu and Toyoura.

On May 22, the Coordinating Committee for Prediction of Volcanic Eruptions and experts reported that volcanic activity would begin to s ubside, b ut the communities near the eruption si tes w ould r equire continued vigilance against volcanic activity.

On June 8, JR started normal operation on the Muroran main line.

On July 10, the Coordinating Committee for Prediction of Volcanic Eruptions and experts reported that the lava dome located below the volcano stopped growing and underground magma activity began to subside. Two of the hotels in the hot spring resort town of Lake Toya were reopened.

On July 13, the Mt. Usu cable car started its normal operation.

On July 18, officials allowed reopening of 16 businesses out of 19 businesses participating in the Toya Tourist Association.

On August 8, the Hokkaido government proposed to zone the areas near Mt. Utu into 4 at the meeting of various project managers in municipality of the vicinity of Mt. Usu (Mt. Usu sy uhen k ankei c hi-cyo kikaku kacyo kaigi).

On August 10, the Coordinating Committee for Prediction of Volcanic Eruptions of Mt. Usu reported that tectonic activity subsided near the western flank of the mountain.

On August 11, officials closed the Mount Usu Eruption Field Emergency Center.

On August 27, the town of Abuta closed its two shelters. All shelters were closed.

On November 1, the Coordinating Committee for Prediction of Volcanic Eruptions and experts reported

that underground mag ma activity b egan to subside, but the communities near the eruption sites would require continued vigilance against volcanic cinders and geothermal activity.

On December 28, the Hokkaido government announced its plan for reconstruction of the areas affected by volcanic activity.

On May 28, 2001, the Coordinating Committee for Prediction of V olcanic Eruptions reported that underground magma activity has subsided, and closed its Mt. Usu subcommittee.

### 5. Countermeasure

In late J une 2000, the Hok kaido g overnment h ad working-level talks with three local agencies to plan reconstruction of local communities affected by volcanic activity. After studying the report created in 1980 by Hok kaido and its project t eam of v olcano and torrent control e xperts, of ficials disc ussed zoning of residential and business in a town/city (Professor Oka da explains that the report was submitted 3 y ears after the 1977 eruption, which was too late to b e used for reconstruction efforts. He also remembers that the suggestions made in the report were not i mplemented because local agencies were not involved in the project). While tour ist-related bus inesses remain in the current hot spring resort ar eas, cit ies and to wns encourage residential ho mes and pu blic fa cilities su ch as schools to loca te in sa fer ar eas by enforcing zoning regulations. In addition to zon ing, P rofessor T adahide U i of H okkaido University sug gested to convert an affected area into an eruption memorial park by preserving some standing bridges and homes in the area. Such a p ark can be used to educate the public and students on s chool trips about the threat of volcanic activity. It can also work as a torrent control structure in case of a mudflow.

On July 23, the city of Date and the towns of Abuta and Sobetsu announced their plans for reconstruction of the areas affected by volcanic activity, in which zoning would be implemented to encourage relocation of housing communities to areas safe from the threat of future eruptions. Officials emphasized that their reconstruction plans would set an example for development of communities nationwide.

Figure 4 and 5 show the zoning plan and the zoning map.

The hazard map of Mt. Usu, which p roved its usefulness during evacuations in the 200 0 eruptions, was updated and distributed in 2002.

Zone	Zones to implement disaster measures in response to the 2000 Mt. Usu eruption			Zones to implement disaster measures for the future eruptions
	Zone A	Zone X	Zone B	Zone C
Description	Areas where craters are located or near a crater. Heavily damaged by hot rocks and mudflows.	Areas that were not damaged by the 2000 eruptions, but are at high risk of mudflows.	Neighboring areas of Zone A. Damaged by hot rocks.	Areas that are not included in the zones A, B or X.
Development plan	The damaged areas by 2000 eruptions are and will be at high risk of mudflows and hot rocks. All types of structures are prohibited within the zone. All structures will be	Areas are at high risk of mudflows that may devastate the community. All types of structures are prohibited within the zone. All structures will be moved to an appropriate	In order to ensure safety of the community, all types of structures are prohibited within the zone. All structures will be moved to an appropriate zone over a short/medium	In order to minimize damage from future volcanic eruptions, hospitals, schools and social welfare facilities will be constructed within the zone over a

## Failure Knowledge Database / 100 Selected Cases

	moved to an appropriate zone. The area will be used for torrent control.	zone. The area will be used for torrent control.	term. The area will be used as a buffer zone between urban districts and disaster-prevention facilities.	short/medium term. Upon further discussion with residents, residential structures will be moved to safer areas.
Land use	Disaster-prevention facilities, intercepting green (green space), areas preserving structures damaged by volcanic activity, natural park.	Disaster-prevention facilities.	Buffer zone (open space, park, etc.)	Businesses (commerce and industry, agriculture, services, etc.) and public institutions (mairie, etc.)

Figure 4. Zoning Adopted by Reconstruction Plan after the 2000 Mt. Usu Eruption [1]

Failure Knowledge Database / 100 Selected Cases

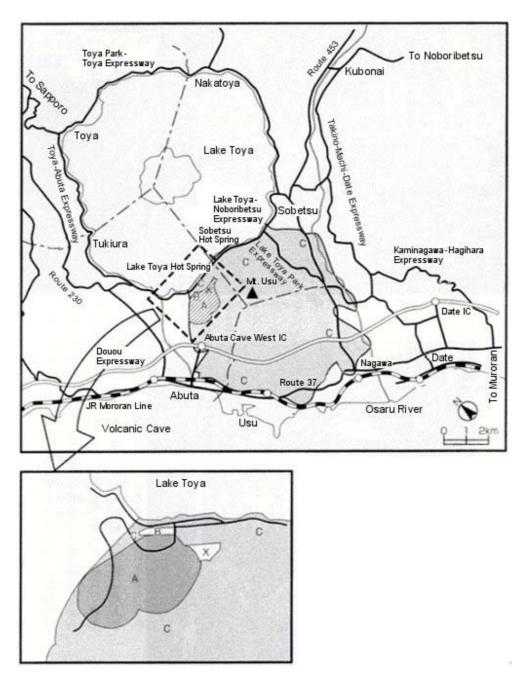


Figure 5. Zoning Map Adopted by Reconstruction Plan after the 2000 Mt. Usu Eruption [1]

## 6. Summary

The significant outcome from the 2000 Mt. Usu er uption was the effectiveness of the crisis management, which was credited for quic k action and evacuation of 16,0 00 people. Experts provided ac curate predictions of Mt. Usu eruptions, saving lives of residents.

Mt. Usu had a long history of volcanic activity, which enabled experts to study the characteristics of its subsurface magma activity. Also, Mt. Usu did not "betray the expert predictions" as Professor Okada says,

and it had many observation sites already set up. Another factor that contributed the zero-casualties was the hazard map. Based on the damages caused by the past eruptions, officials had created a hazard map that showed a reas potentially threatened by an eruption, and distributed a c opy of it to every home in t he communities near Mt. Usu. Note that a hazard map itself does not help saving lives. It must be utilized to effectively warn the public of a volcanic eruption a lot ear lier than it a ctually occ urs. For example, the 1985 eruption of the Nevado del Ru iz volcano in Co lombia caused devastating damages (devastated th e town of Armero and killed 20,000 people) as predicted by the hazard map. Although a preliminary hazard map for Ruiz was completed one month before the 1985 eruption, it was not adequately utilized to save the lives lost when the mudflows struck.

The cases illustrate the difference in transferring information of the continually changing situations.

The Usu Volcano Observatory of Hokkaido University (Professor Okada, director) provided information to two independent agenci es that h ad resp onsibility in different c risis-management du ties: the Sapporo District Meteorological Observatory that issues of ficial volcanic information, and the Hokka ido government that determines necessary e mergency measures. While a meteorological observatory was responsible for observation and disclosure of volcanic activity, the Fire and Disaster Prevention Division of the Hokkaido government was responsible for issuance of evacuation advisories and directives. In addition to the se two agencies, the Usu Volcano Obs ervatory of Hokka ido University had press conferences to explain the ongoing volcanic activity in a timely manner to the public. This communication system was proven effective in providing accurate information in time to minimize damages. As a social psychologist said, "warning is effective for saving lives, if the hazardous situation is presented in an easy-to-understand manner to the people in crisis".

Learned from the Mt. Unzen eruption in the past, officials had been emphasizing the importance of the hazard map and encouraging the local residents to study it thoroughly just in case of Mt. Usu eruption. The fact that the residents all knew about the Mt. Usu hazard map made a quick evacuation possible.

Officials all placed maximum priority on human life. Mayors of cities and towns made efforts to persuade residents to evacu ate of ficially through em ergency bullet ins as w ell as uno fficially through interviews taken by mass media. A fter the first eruption of Mt. Usu, the Cabinet Security Affairs and Cris is Management Of fice or dered railways to provide extr a service for eva cuation of r esidents (railways suspended express services at the Osyamanbe Station and brought the railcars to Toya). Compare to the evacuation e fforts in the 1995 Great H anshin-Awaji Earthquake, of ficials and agencies showed a vast improvement in crisis management.

### 7. Knowledge

An effective communication system is essential for efficient and quick evacuation of residents.

Disaster prevention requires people's cooperation and understanding on disaster through evacuation drills and education.

Professor Okada pointed out in his research paper, which was published before the 2000 Mt. Usu eruption,

that scientists, of ficials and mass media could assist people by collaborating closely to assure safety of community. This attitude (in his words, the scheme "mitigation tetrahedron relation") works for all types of disasters and accidents.

Also the important is a swift development of reconstruction plan a fter a disaster. As the proverb says, "Strike the iron while it is hot". Otherwise, a plan becomes difficult to execute.

#### 8. Background

Mt. Usu is said to have 100,000-year long history of volcanic activity. A caldera was formed about 100,000 yeas ago when a large eruption emptied the magma chamber beneath the volcano. The island at the center of the water-filled caldera was formed as the result of a series of eruptions occurred about 40,000 years ago. The current stratovolcano was formed as many eruptions occurred in the southern part of the caldera rim about 20,000 years ago. The current shape of the southwestern frank was formed about 7,000 y ears ago. The next eruption of Mt. Usu w as in 1663, for the first tim e in 7,000 y ears. Since then, there were 8 eruptions, once in every 20 to 50 years. All 8 activities continued for 1 to 2 y ears before Mt. Usu rested again for decades.

All eruptions in the past accompanied noticeable precursors, which lasted 3 to 10 days. The longest term of precursors was 6 months recorded in the 1944 eruption, and the shortest term was 32 hours recorded in the 1977 eruption, which killed 3 people in mudflows.

### References

[1] The Hokkaido Shimbun Press (Editor) (2002) 2000-Nen Usu-Zan Funka (The 2000 Mt. Usu Eruption), The Hokkaido Shimbun Press.